

# Mapping Marine Mammal Activity In and Near U.S.Navy Training Areas

## 











#### **U.S. Navy Marine Species** Monitoring (MSM) Program

The U.S. Navy conducts monitoring of protected marine species, including marine mammals and sea turtles, in order to:

Assess potential effects from at-sea activities

Improve data on regional animal distribution

Marine species monitoring surveys are conducted in the Atlantic, Gulf of Mexico, Gulf of Alaska, Pacific Northwest, Hawaii, Southern California, and the Mariana Islands



Kristen Ampela, Jessica Aschettino, Andrea Balla-Holden, Joel Bell, Anders Burvall, Matthew Cooper, Jonathan Crain, Michael Davis Andrew DiMatteo, Daniel Engelhaupt, Peter Hille, Grant Miller-Francisco, Morgan Richie, Michael Richlen, Nicholas Stadille, Robert Uyeyama



Support basic science for environmental assessments

#### Marine Mammal Monitoring during Pile Driving at Naval Base Kitsap Bangor, Washington

In-water construction using pile driving creates underwater noise that may affect marine life

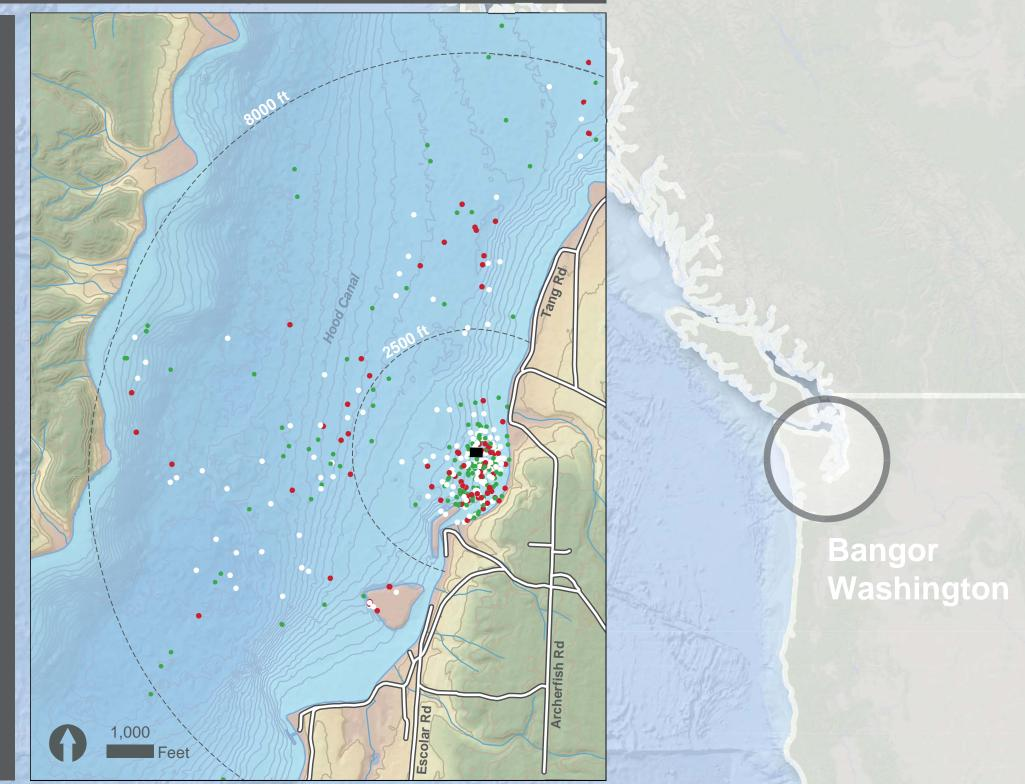
Project objectives: Characterize the occurrence of cetaceans, pinnipeds and seabirds in waters adjacent to NBK at Bangor

Monitor reactions of marine mammals and seabirds in conjunction with pile driving activities

Marine mammal sighting locations were categorized by time relative to vibratory pile driving

This enabled biologists to evaluate animal position before, during, and after construction, and in relation to the ensonified zone

Pile Driving Location Harbor Seal Sighting	-	Average Distance to Activity
Pre Activity	$\bigcirc$	2000 ft
During Activity		2600 ft
Post Activity		3100 ft
-		



Humpback Whale Tagging off Virginia Beach Virginia

60

Virginia

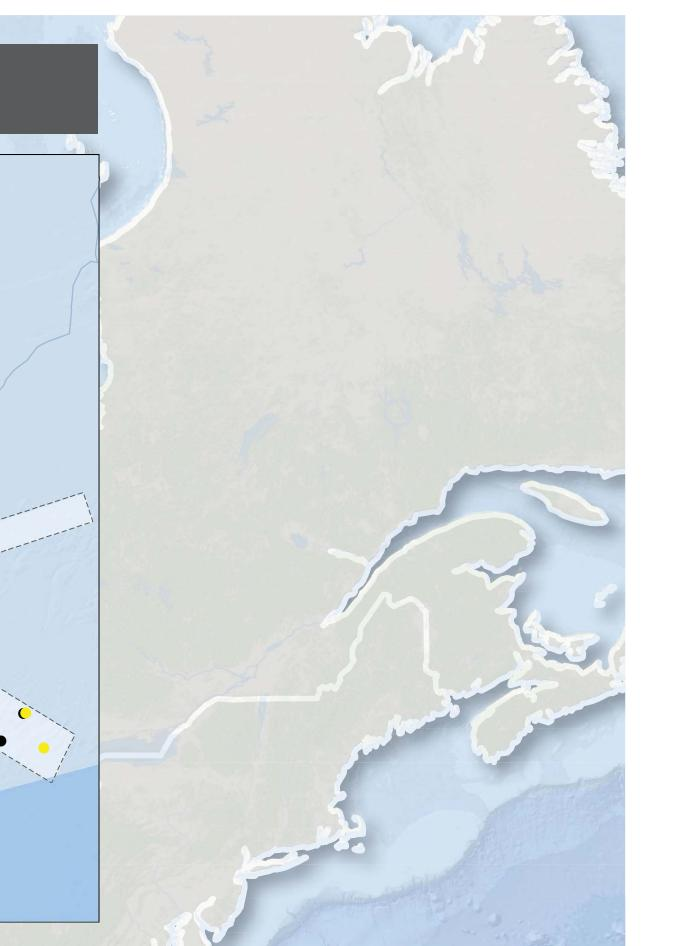
Migrating humpback whales can occur in the vicinity of shipping lanes and U.S. Navy training areas in the Hampton Roads mid-Atlantic region

Project objectives: Collect data on the occurrence and behavior of humpback whales in the region

Investigate whether humpback whales congregate in shipping lanes and/or U.S. Navy training areas

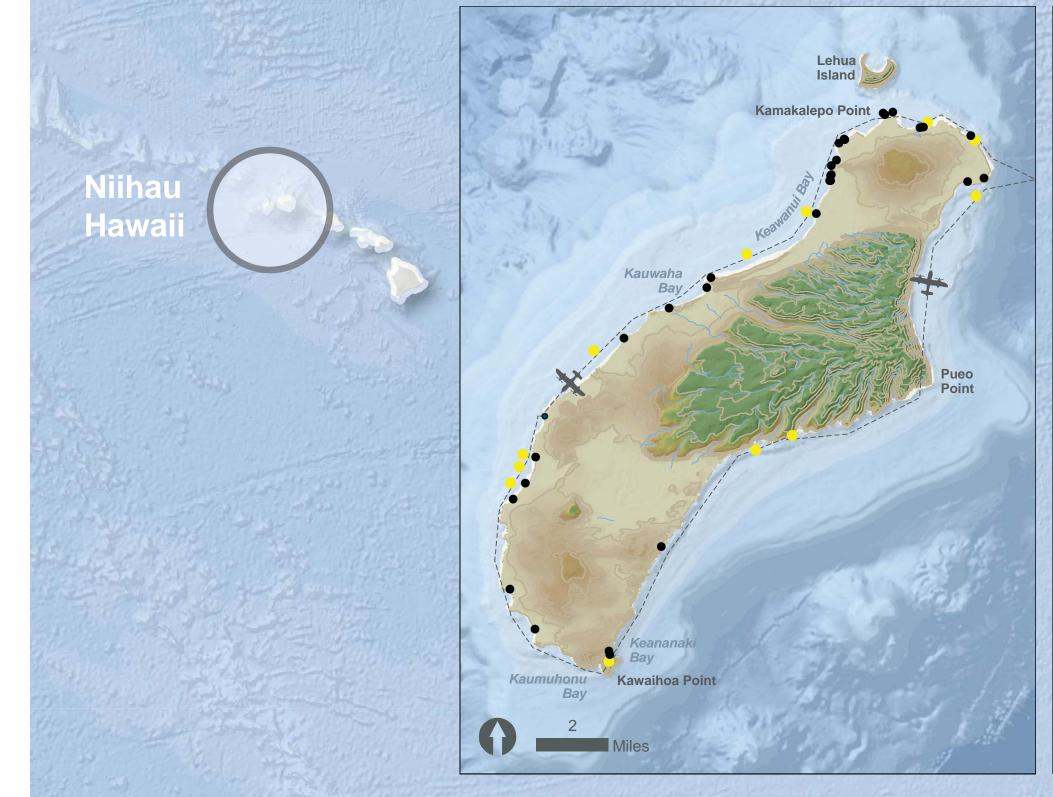
Locations of humpback and fin whales during behavioral "focal follow" surveys were plotted in relation to shipping lanes and Navy training areas

Shipping Lane Study Area Exercise Area Fin Whale Humpback Lane



#### North Pacific Ocean

#### Monk Seal Surveys at Niihau Hawaii



The island of Niihau is adjacent to the U.S. Navy's Pacific Range Missile Facility, and supports a population of Hawaiian monk seals

- **Project objectives:** Assess the relative detectability of stranded animals, using hauled-out seals as "proxies", from aerial vs. ground-based survey platforms
- Assess the feasibility of circumnavigating the island from aircraft while maintaining continual visual coverage of shoreline areas
- The total number of monk seal sightings observed from aircraft vs. ground were compared
- 43 monk seal sightings were observed from the ground, vs. 17 from the air

Flight Path **Monk Seal Sightings** Ground Aerial

North Atlantic Ocean

Virginia Beach

/irginia



POWERED BY

### 

Cetacean Observation & Marine Protected Animal Survey Software

- Visual survey data collection and data management for Navy marine species monitoring (MSM) surveys
- Integrated data collection System
- Multiple survey platforms Vessal, aerial, and shore station Data collection app outputs data compliant with the Navy's MSM Data Standard

Field Data Collection

- iPad-based native app, fully functional offline
- Supports many simultaneous surveys and multiple configurations
- Detailed basemaps and base layers that can be independently queried and edited
- Data forms specific to each survey type for efficient data collection and reporting
- Secure authentication against COMPASS web portal

Standardized MSM Data Model

- Standardization of multiple data types collected by multiple Navyfunded performers using a variety of protocols
- Allows comparison and meta-analysis of multiple datasets
- Provides a common structure for delivery of Navy-funded data to various data repositories (EIMS, OBIS-SEAMAP)

Secure portal accessible from any internet connection

Manage surveys, data, and users

Veb Portal

Initiate and configure new surveys

View/Query collected data on a web map

Export survey data to multiple formats and as a deliverables compatible with the Navy Environmental Information Management System (EIMS)