Submitted to:

Naval Facilities Engineering Command Atlantic under Contract Nos. N62470-10-D-3011 (TO 48) and N62470-15-D-8006 (TO 07), issued to HDR, Inc.





Prepared by

Heather J. Foley, Nicola J. Quick, Danielle M. Waples, Zach T. Swaim, and Andrew J. Read

Division of Marine Science and Conservation Nicholas School of the Environment Duke University 135 Duke Marine Lab Road Beaufort, NC 28516

Submitted by:



Project in the Virginia Capes
OPAREA-Cape Hatteras, NC:
2015 Annual Progress Report



June 2016

Suggested Citation:

Foley, H.J., N.J. Quick, D.M. Waples, Z.T. Swaim, and A.J. Read. 2016. *Deep Divers and Satellite Tagging Project in the Virginia Capes OPAREA–Cape Hatteras, North Carolina: 2015 Annual Progress Report.* Prepared for United States Fleet Forces Command. Submitted to Naval Facilities Engineering Command Atlantic, Norfolk, Virginia, under Contract Nos. N62470-10-3011 (TO) 48 and N62470-15-D-8006 (TO 07) issued to HDR, Inc., Virginia Beach, Virginia. 12 February 2016.

Cover Photo Credit:

Satellite-tagged sperm whale (*Physeter macrocephalus*) off Cape Hatteras, North Carolina. Photographed by Heather Foley, Duke University, taken under National Oceanic and Atmospheric Administration Scientific Permit No. 14450 (Bonnie Ponwith) and National Oceanic and Atmospheric Administration General Authorization Letter of Confirmation 16185 held by Duke University.

This project is funded by US Fleet Forces Command and managed by Naval Facilities Engineering Command Atlantic as part of the US Navy's marine species monitoring program.

Table of Contents

Ac	ror	nyms and Abbreviations	ii
1.	h	ntroduction	1
2.	N	Nethods	1
	2.1	FIELD EFFORT	1
	2.2	Data Analysis	3
	2.3	Data Storage	3
3.	R	Results	3
;	3.1	FIELD EFFORT	3
;	3.2	TAGGING	24
,	3.3	BIOPSY SAMPLING	24
4.	Δ	Acknowledgements	32
5.	L	iterature Cited	32
Fi	au	ires	
Fiç	gure	e 1. The R/V <i>R.T. Barber</i>	2
Fi	gure	e 2. Field effort in the Cape Hatteras survey area, January 2015–December 2015	5
Fiç	-	e 3. Distribution of all cetacean sightings observed during fieldwork in the Cape Hatteras survey area, January 2015–December 2015	10
Fiç	-	e 4. Distribution of bottlenose dolphin sightings indicating group size observed during fieldwork in the Cape Hatteras survey area, January 2015—December 2015	11
Fiç	_	e 5. Distribution of Atlantic spotted dolphin sightings indicating group size observed during fieldwork in the Cape Hatteras survey area, January 2015–December 2015	12
Fiç	_	e 6. Distribution of short-finned pilot whale sightings indicating group size observed during fieldwork in the Cape Hatteras survey area, January 2015–December 2015	13
Fiç		e 7. Distribution of Risso's dolphin sightings indicating group size observed during fieldwork in the Cape Hatteras survey area, January 2015–December 2015	14
Fiç		e 8. Distribution of short-beaked common dolphin sightings indicating group size observed during fieldwork in the Cape Hatteras survey area, January 2015– December 2015	15
Fiç	gure	e 9. Distribution of sperm whale sightings indicating group size observed during fieldwork in the Cape Hatteras survey area, January 2015–December 2015	
Fiç	•	e 10. Distribution of Cuvier's beaked whale sightings indicating group size observed during fieldwork in the Cape Hatteras survey area, January 2015–December 2015	17
Fiç	-	e 11. Distribution of Kogia spp. sightings indicating group size observed during fieldwork in the Cape Hatteras survey area, January 2015—December 2015	18

Figure 12. Distribution of unidentified beaked whale sightings indicating group size observed during fieldwork in the Cape Hatteras survey area, January 2015–December 2015	19
Figure 13. Distribution of unidentified small whale sightings indicating group size observed during fieldwork in the Cape Hatteras survey area, January 2015–December 2015	20
Figure 14. Distribution of unidentified delphinid sightings indicating group size observed during fieldwork in the Cape Hatteras survey area, January 2015–December 2015	21
Figure 15. Distribution of sea turtle sightings observed during fieldwork in the Cape Hatteras survey area, January 2015–December 2015 Error! Bookmark not defi	ned.
Figure 16. Locations of tag deployments in the Cape Hatteras survey area, January 2015— December 2015	27
Figure 17. Dive profile of Gm_15_145b from 25 May 2015 DTag record. Red symbols designate foraging buzzes	28
Figure 18. Dive profile of Gm_15_153a from 02 June 2015 DTag record. Red symbols designate foraging buzzes	28
Figure 19. Distribution of biopsy sample locations collected during fieldwork in the Cape Hatteras survey area, January 2015–December 2015	31
Tables	
Table 1. Effort details for fieldwork in the Cape Hatteras survey area, January 2015– December 2015	4
Table 2. Cetacean sightings observed during fieldwork in the Cape Hatteras survey area, January 2015–December 2015.	6
Table 3. Number of cetacean sightings for each species observed during fieldwork in the Cape Hatteras survey area, January 2015–December 2015	9
Table 4. Sea turtle sightings observed during fieldwork in the Cape Hatteras survey area, January 2015–December 2015	22
Table 5. Tag deployments on odontocete cetaceans in the Cape Hatteras survey area, January–December 2015.	25
Table 6. Summary of satellite tag deployments in the Cape Hatteras survey area, January–December 2015	29
Table 7. Biopsy samples collected from animals during fieldwork in the Cape Hatteras survey area, January 2015–December 2015	30

Acronyms and Abbreviations

DTag digital acoustic tag

hr hour(s)

m meter(s)

NOAA National Oceanic and Atmospheric Administration

R/V Research Vessel

U.S. United States

DoN Deep Divers and Satellite	Tagging Project in the Virginia	a Capes OPAREA–Cape I	Hatteras, NC: 2015 Annual	Progress Report
	This page inte	ntionally left blan	k.	
				luno 2016 Liv

1. Introduction

1

- 2 This report forms part of a multi-institutional monitoring project intended to provide information
- 3 on the species composition, population identity, density and baseline behavior of marine
- 4 mammals and sea turtles present in United States (U.S.) Navy range complexes along the U.S.
- 5 Atlantic coast. The program began in 2007, with baseline aerial and vessel surveys and a
- 6 passive acoustic monitoring program in Onslow Bay, North Carolina, and has since expanded to
- 7 include study areas off Jacksonville, Florida, and Cape Hatteras, North Carolina. Off Cape
- 8 Hatteras, six years of surveys have provided information on the complex patterns of distribution
- 9 and diversity of the marine mammals and sea turtles in this highly productive area. The current
- 10 report builds on this past body of work and describes activities conducted during both the Deep
- 11 Divers and Satellite Tagging projects conducted off Cape Hatteras between January and
- 12 December 2015. This constitutes the third year of the Deep Divers project, which focuses on the
- 13 distribution and ecology of several deep-diving odontocete species, including: beaked whales
- 14 (Cuvier's beaked whale, Ziphius cavirostris, and Mesoplodon spp.); short-finned pilot whale
- 15 (Globicephala macrorhynchus); and sperm whale (Physeter macrocephalus). To achieve a
- 16 more robust picture of the medium-term movement patterns of these and other odontocete
- 17 cetaceans in the Cape Hatteras survey area, we began a satellite-tagging project in 2014.
- 18 Satellite-tagging field effort and associated sightings are presented here; preliminary analyses
- of movement data are available in a separate report generated by Cascadia Research
- 20 Collective (see Baird et al. 2016). Additional photo-identification and biopsy survey effort was
- 21 also conducted in the Cape Hatteras study site this year and is reported separately in Foley et
- 22 <u>al. (2016)</u>.

23 2. Methods

24 2.1 Field Effort

- 25 Observers concentrated fieldwork along the shelf break off Cape Hatteras, North Carolina,
- 26 where previous vessel and aerial surveys consistently demonstrated high densities of deep-
- 27 diving odontocetes. When conditions permitted, surveys extended into deeper, pelagic waters
- 28 beyond the shelf break. Field effort focused on deploying digital acoustic tags (DTags) and
- 29 satellite tags on several deep-diving odontocete species.
- 30 Observers conducted fieldwork from the Research Vessel (R/V) Richard T. Barber from May
- 31 through October 2015 (**Figure 1**).
- 32 During these surveys, researchers made observations with naked eve and 7 x 50 binoculars.
- 33 Two observers (one port and one starboard) scanned constantly from straight ahead to 90
- 34 degrees abeam either side of the track. Observers recorded the location, size and behavior of
- each group. Sea turtles were recorded in passing mode, noting the location and species identity
- 36 of each sighting. Weather conditions, sea state, depth and sea-surface temperature at each
- 37 sighting were recorded at regular intervals and whenever sighting conditions changed. All data
- were recorded on an Apple iPad tablet linked to a geographic positioning system unit.



Figure 1. The R/V R.T. Barber.

Whenever possible, observers obtained photographs of odontocete cetaceans for individual photo-identification; observers also used these photographs to confirm species identification at each sighting. Photographs were obtained with Canon or Nikon digital single-lens reflex cameras (equipped with 100 to 400-millimeter zoom lenses) in 24-bit color at a resolution of 3072 × 2048 pixels saved in .jpg format. Remote biopsy-sampling methods were used to collect small skin and blubber samples using a variety of 27- to 68-kilogram pull crossbows, depending on the species and sampling distance. Biopsy samples were collected with specialized 2.5-centimeter stainless-steel biopsy tips attached to a modified bolt, typically fired from the bow of the survey vessel.

Observers made every attempt to select well-marked animals in discrete groups of whales as focal animals for tagging; no whales were tagged from groups that included neonates. Prior to tagging the focal animal, observers obtained photographs of all individuals in the group. Each focal whale was equipped with a Version 2 digital acoustic tag (DTag) (Johnson and Tyack 2003), programmed to remain on the whale for approximately four hours (hr). The DTag is a small, lightweight archival tag attached to whales with four silicone-rubber suction cups using a carbon-fiber pole. The DTag was equipped with a pressure sensor, three-axis magnetometer and accelerometers that measure depth, heading, pitch, and roll. The tag contained two hydrophones that record stereo sound continuously at a sampling rate of 192 kilohertz. The tag was also equipped with a very high frequency transmitter that allowed observers to track tagged animals at the surface and facilitates re-location of the tag when it released from the whale. All data were recorded on the tag and later downloaded through an infrared port for calibration and

- 1 analysis. The length of tag deployments was controlled by programming the release mechanism
- 2 prior to attachment.
- 3 Please refer to Cascadia Research Collective's report (Baird et al. 2016) for details of satellite
- 4 tagging methods.

5 2.2 Data Analysis

- 6 All vessel survey effort and sighting data were compiled using *ArcGIS* 10.3.2 (ESRI, Redlands,
- 7 California). All sighting data from January through December 2015 will be contributed to Ocean
- 8 Biogeographic Information System Spatial Ecological Analysis of Megavertebrate Populations
- 9 (http://seamap.env.duke.edu/).

10 2.3 Data Storage

- 11 All acoustic, visual survey and photographic data were archived on digital media and backed up
- on a Duke University network server.

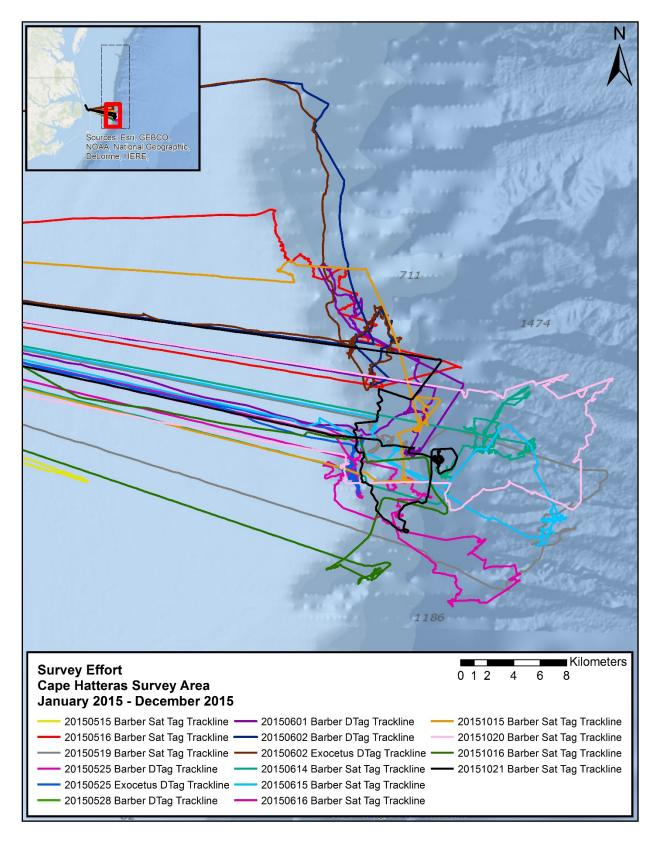
13 3. Results

14 3.1 Field Effort

- 15 Fieldwork was conducted on 14 days between May and October 2015. Ten days were
- dedicated to the Satellite Tagging project and four days to the Deep Diver project (**Table 1**). On
- 17 two occasions, 25 May and 02 June 2015, observers used two survey vessels- the R/V R.T.
- 18 Barber and a smaller rigid-hulled inflatable boat the R/V Exocetus.
- 19 In total, this fieldwork yielded 707.6 kilometers and 105.2 hr of effort (**Table 1, Figure 2**). Eight
- 20 species of cetaceans were encountered, including 59 sightings of deep-diving odontocetes:
- short-finned pilot whale (n=43), Cuvier's beaked whale (n=12), unidentified beaked whale (n=1),
- 22 and three sperm whales. Other sightings included: bottlenose dolphin (*Tursiops truncatus*,
- 23 n=37); Risso's dolphin (*Grampus griseus, n=1*); common dolphin (*Delphinus delphis, n=2*);
- 24 Atlantic spotted dolphin (*Stenella frontalis*, *n*=2); dwarf or pygmy sperm whale (*Kogia* sp., *n*=1);
- 25 unidentified delphinid (n=1); and unidentified small whale (n=1) (**Tables 2 and 3**, **Figures 3**
- through 14). Five sea turtles were also encountered during 2015: four leatherback turtles
- 27 (Dermochelys coriacea) and one loggerhead turtle (Caretta caretta) (Tables 4 and 5, Figure
- 28 **15**).

1 Table 1. Effort details for fieldwork in the Cape Hatteras survey area, January –December 2015.

Date	Sea State	km Surveyed	Survey Time (hr:min)	At-Sea Time (hr:min)	Project	Platform
15-May-15	N/A	N/A	N/A	04:21	Sat Tagging	R/V R.T. Barber
16-May-15	2-3	42.7	06:35	10:44	Sat Tagging	R/V R.T. Barber
19-May-15	2-5	67.1	08:59	13:09	Sat Tagging	R/V R.T. Barber
25-May-15	2-3	30.4	08:58	13:48	Deep Divers	R/V R.T. Barber
25-May-15	2-3	27.8	09:00	13:48	Deep Divers	R/V Exocetus
28-May-15	N/A	N/A	N/A	03:03	Deep Divers	R/V R.T. Barber
01-Jun-15	1-2	61.8	07:24	12:14	Deep Divers	R/V R.T. Barber
02-Jun-15	3	48.6	07:07	12:20	Deep Divers	R/V R.T. Barber
02-Jun-15	3	50	07:08	12:19	Deep Divers	R/V Exocetus
14-Jun-15	1-2	65.4	09:00	12:52	Sat Tagging	R/V R.T. Barber
15-Jun-15	2-3	62.4	07:30	11:26	Sat Tagging	R/V R.T. Barber
16-Jun-15	3	63.4	09:03	13:24	Sat Tagging	R/V R.T. Barber
15-Oct-15	3-4	44.2	06:07	10:29	Sat Tagging	R/V R.T. Barber
16-Oct-15	4-5	37.7	04:22	09:51	Sat Tagging	R/V R.T. Barber
20-Oct-15	1-3	57.3	07:12	11:14	Sat Tagging	R/V R.T. Barber
21-Oct-15	1-3	48.8	06:45	10:15	Sat Tagging	R/V R.T. Barber



2 Figure 2. Field effort in the Cape Hatteras survey area, January 2015–December 2015.

Table 2. Cetacean sightings observed during fieldwork in the Cape Hatteras survey area, January 2015–December 2015.

Date	Time (EDT)	Latitude (N)	Longitude (W)	Species	Common Name	Group Size	Biopsy Samples	Photo-ID images	Tag IDs
16-May-15	8:10	35.79295	74.86173	G. macrorhynchus	Short-finned pilot whale	23	1	312	GmTag122
16-May-15	9:49	35.76130	74.84429	T. truncatus	Bottlenose dolphin	6	0	0	
16-May-15	9:54	35.76166	74.84189	G. macrorhynchus	Short-finned pilot whale	55	0	190	
16-May-15	10:47	35.75313	74.81363	G. macrorhynchus	Short-finned pilot whale	22	0	160	
16-May-15	11:30	35.73598	74.80389	G. macrorhynchus	Short-finned pilot whale	14	1	311	GmTag123
16-May-15	12:37	35.71844	74.80125	G. macrorhynchus	Short-finned pilot whale	na	0	0	
16-May-15	12:43	35.71403	74.79385	G. griseus	Risso's dolphin	1	0	21	
16-May-15	12:52	35.71925	74.79357	G. macrorhynchus	Short-finned pilot whale	10	1	76	GmTag124
16-May-15	14:10	35.67298	74.79300	G. macrorhynchus	Short-finned pilot whale	12	0	18	
19-May-15	8:29	35.55354	74.75070	N/A	Unid. delphinid	1	0	0	
19-May-15	8:50	35.53599	74.70155	T. truncatus	Bottlenose dolphin	6	1	81	TtTag024
19-May-15	8:52	35.53599	74.70155	G. macrorhynchus	Short-finned pilot whale	8	0	18	
19-May-15	9:56	35.56456	74.68098	G. macrorhynchus	Short-finned pilot whale	2	0	17	
19-May-15	10:15	35.56796	-74.66654	G. macrorhynchus	Short-finned pilot whale	8	0	23	
19-May-15	10:47	35.57486	74.68080	G. macrorhynchus	Short-finned pilot whale	7	0	19	
19-May-15	11:03	35.58138	74.67811	Z. cavirostris	Cuvier's beaked whale	5	0	8	
19-May-15	12:46	35.62489	74.67919	T. truncatus	Bottlenose dolphin	2	0	0	
19-May-15	13:15	35.62348	74.76933	G. macrorhynchus	Short-finned pilot whale	6	0	0	
19-May-15	14:18	35.63858	74.77950	G. macrorhynchus	Short-finned pilot whale	8	0	13	
19-May-15	14:29	35.63473	74.78374	G. macrorhynchus	Short-finned pilot whale	7	0	6	
19-May-15	15:11	35.63278	74.79019	G. macrorhynchus	Short-finned pilot whale	6	0	48	GmTag125
19-May-15	15:58	35.64398	74.79382	G. macrorhynchus	Short-finned pilot whale	150	0	271	GmTags126-127
19-May-15	15:59	35.64411	74.79394	D. delphis	Short-beaked common dolphin	na	0	0	
19-May-15	16:09	35.64480	74.79463	T. truncatus	Bottlenose dolphin	5	0	0	
25-May-15	8:43	35.63838	74.80333	G. macrorhynchus	Short-finned pilot whale	500	4	873	Gm_15_145a & b
25-May-15	10:12	35.62233	74.80703	D. delphis	Short-beaked common dolphin	150	0	0	
25-May-15	10:15	35.62102	74.80732	S. frontalis	Atlantic spotted dolphin	10	0	0	
25-May-15	12:19	35.61481	74.81346	T. truncatus	Bottlenose dolphin	4	0	0	
1-Jun-15	8:31	35.64130	74.79160	T. truncatus	Bottlenose dolphin	25	0	0	
1-Jun-15	8:48	35.65786	74.76828	N/A	Unid. beaked whale	2	0	0	

Date	Time (EDT)	Latitude (N)	Longitude (W)	Species	Common Name	Group Size	Biopsy Samples	Photo-ID images	Tag IDs
1-Jun-15	10:54	35.75527	74.82574	G. macrorhynchus	Short-finned pilot whale	50	0	276	Gm_15_152a
1-Jun-15	12:21	35.72815	74.80311	T. truncatus	Bottlenose dolphin	35	0	6	
1-Jun-15	13:11	35.69894	74.78115	T. truncatus	Bottlenose dolphin	5	0	0	
1-Jun-15	14:03	35.62642	74.76702	Z. cavirostris	Cuvier's beaked whale	8	1	182	
2-Jun-15	8:54	35.87385	74.83942	T. truncatus	Bottlenose dolphin	8	0	0	
2-Jun-15	9:02	35.85476	74.83340	G. macrorhynchus	Short-finned pilot whale	12	0	17	
2-Jun-15	9:05	35.86012	74.82661	T. truncatus	Bottlenose dolphin	20	0	0	
2-Jun-15	10:09	35.72945	74.82369	T. truncatus	Bottlenose dolphin	2	0	0	
2-Jun-15	10:13	35.70818	74.79501	T. truncatus	Bottlenose dolphin	15	0	0	
2-Jun-15	10:20	35.70370	74.81247	G. macrorhynchus	Short-finned pilot whale	8	0	9	
2-Jun-15	10:45	35.67070	74.79778	G. macrorhynchus	Short-finned pilot whale	60	1	371	Gm_15_153a
2-Jun-15	11:05	35.67797	74.79314	T. truncatus	Bottlenose dolphin	10	0	8	
14-Jun-15	8:50	35.59762	74.74354	Z. cavirostris	Cuvier's beaked whale	6	1	34	ZcTag038-039
14-Jun-15	10:40	35.63217	74.72476	P. macrocephalus	Sperm whale	2	0	42	
14-Jun-15	11:14	35.63957	74.71098	T. truncatus	Bottlenose dolphin	1	0	0	
14-Jun-15	12:00	35.63462	74.72376	G. macrorhynchus	Short-finned pilot whale	15	0	49	
14-Jun-15	12:50	35.63992	74.71790	Kogia sp.	Dwarf or pygmy sperm whale	1	0	77	
14-Jun-15	12:57	35.65074	74.70986	Z. cavirostris	Cuvier's beaked whale	3	0	0	
14-Jun-15	13:25	35.67259	74.68733	T. truncatus	Bottlenose dolphin	6	0	0	
14-Jun-15	13:41	35.66707	74.68748	T. truncatus	Bottlenose dolphin	13	0	0	
14-Jun-15	13:50	35.66067	74.70548	T. truncatus	Bottlenose dolphin	25	0	0	
14-Jun-15	14:02	35.63369	74.71797	Z. cavirostris	Cuvier's beaked whale	1	0	0	
14-Jun-15	14:04	35.63057	74.71848	P. macrocephalus	Sperm whale	8	0	277	PmTag026
14-Jun-15	15:22	35.62987	74.68997	Z. cavirostris	Cuvier's beaked whale	7	0	202	ZcTag040
15-Jun-15	8:30	35.64804	74.82995	G. macrorhynchus	Short-finned pilot whale	13	0	35	
15-Jun-15	8:51	35.62550	74.79265	T. truncatus	Bottlenose dolphin	6	0	0	
15-Jun-15	8:52	35.62550	74.79265	G. macrorhynchus	Short-finned pilot whale	60	0	0	
15-Jun-15	9:35	35.64661	74.70176	G. macrorhynchus	Short-finned pilot whale	3	0	0	
15-Jun-15	10:29	35.58187	74.67213	Z. cavirostris	Cuvier's beaked whale	7	0	18	
15-Jun-15	12:37	35.56550	74.68020	Z. cavirostris	Cuvier's beaked whale	4	0	20	
15-Jun-15	14:32	35.63025	74.77590	Z. cavirostris	Cuvier's beaked whale	3	0	22	
15-Jun-15	15:12	35.63950	74.79335	G. macrorhynchus	Short-finned pilot whale	120	0	159	

Date	Time (EDT)	Latitude (N)	Longitude (W)	Species	Common Name	Group Size	Biopsy Samples	Photo-ID images	Tag IDs
15-Jun-15	15:34	35.64412	74.79282	T. truncatus	Bottlenose dolphin	4	0	0	
16-Jun-15	8:25	35.61218	74.81320	T. truncatus	Bottlenose dolphin	12	0	53	
16-Jun-15	9:05	35.58471	74.78793	T. truncatus	Bottlenose dolphin	12	0	56	
16-Jun-15	9:53	35.57096	74.72561	P. macrocephalus	Sperm whale	1	0	26	
16-Jun-15	11:04	35.54044	74.69586	S. frontalis	Atlantic spotted dolphin	75	1	9	
16-Jun-15	11:44	35.52331	74.73900	T. truncatus	Bottlenose dolphin	8	0	45	
16-Jun-15	12:25	35.55178	74.75058	T. truncatus	Bottlenose dolphin	8	0	5	
16-Jun-15	12:58	35.58636	74.77635	G. macrorhynchus	Short-finned pilot whale	20	0	247	GmTag128
16-Jun-15	14:34	35.59746	74.75438	G. macrorhynchus	Short-finned pilot whale	60	0	161	GmTags129-131
16-Jun-15	14:49	35.59875	74.76268	T. truncatus	Bottlenose dolphin	12	0	44	
15-Oct-15	9:27	35.60758	74.79089	T. truncatus	Bottlenose dolphin	1	0	0	
15-Oct-15	9:47	35.60896	74.76981	Z. cavirostris	Cuvier's beaked whale	2	0	61	ZcTag041
15-Oct-15	11:13	35.60958	74.77141	T. truncatus	Bottlenose dolphin	11	0	181	
15-Oct-15	12:26	35.66785	74.76592	G. macrorhynchus	Short-finned pilot whale	20	0	206	GmTags134-135
15-Oct-15	12:26	35.66783	74.76580	T. truncatus	Bottlenose dolphin	8	0	9	TtTag026
15-Oct-15	15:12	35.75163	74.85757	T. truncatus	Bottlenose dolphin	9	0	17	
16-Oct-15	9:11	35.62099	74.79684	T. truncatus	Bottlenose dolphin	1	0	0	
16-Oct-15	10:57	35.54939	74.82383	G. macrorhynchus	Short-finned pilot whale	12	0	19	
16-Oct-15	11:00	35.54916	74.82195	T. truncatus	Bottlenose dolphin	2	0	0	
16-Oct-15	11:32	35.54177	74.79561	G. macrorhynchus	Short-finned pilot whale	16	0	80	GmTag136
20-Oct-15	9:15	35.62412	74.81155	G. macrorhynchus	Short-finned pilot whale	50	0	392	GmTags137-138
20-Oct-15	9:52	35.61689	74.81233	T. truncatus	Bottlenose dolphin	1	0	0	
20-Oct-15	10:44	35.60668	74.74044	N/A	Unid. small whale	1	0	0	
20-Oct-15	11:07	35.58929	74.73613	G. macrorhynchus	Short-finned pilot whale	7	0	69	
20-Oct-15	11:43	35.60010	74.68501	G. macrorhynchus	Short-finned pilot whale	5	0	9	
20-Oct-15	11:58	35.59025	74.66042	G. macrorhynchus	Short-finned pilot whale	2	0	0	
20-Oct-15	12:34	35.62144	74.65622	G. macrorhynchus	Short-finned pilot whale	60	0	570	GmTag139
20-Oct-15	14:18	35.66573	74.65122	G. macrorhynchus	Short-finned pilot whale	8	0	12	
20-Oct-15	14:37	35.67136	74.67471	G. macrorhynchus	Short-finned pilot whale	6	0	0	
20-Oct-15	14:42	35.67382	74.67659	T. truncatus	Bottlenose dolphin	20	0	187	TtTag027
20-Oct-15	15:17	35.67421	74.68276	G. macrorhynchus	Short-finned pilot whale	12	0	19	
20-Oct-15	15:28	35.67668	74.68404	T. truncatus	Bottlenose dolphin	9	0	0	
20-Oct-15	15:36	35.66581	74.70386	G. macrorhynchus	Short-finned pilot whale	20	0	202	GmTag140

Date	Time (EDT)	Latitude (N)	Longitude (W)	Species	Common Name	Group Size	Biopsy Samples	Photo-ID images	Tag IDs
20-Oct-15	16:07	35.66794	74.72904	G. macrorhynchus	Short-finned pilot whale	18	0	330	GmTag141
21-Oct-15	9:04	35.63329	74.78714	T. truncatus	Bottlenose dolphin	6	0	0	
21-Oct-15	9:15	35.63119	74.76509	T. truncatus	Bottlenose dolphin	35	0	0	
21-Oct-15	9:16	35.63122	74.76502	G. macrorhynchus	Short-finned pilot whale	10	0	98	GmTag142
21-Oct-15	9:52	35.62368	74.75185	Z. cavirostris	Cuvier's beaked whale	4	0	239	ZcTags042-043
21-Oct-15	10:06	35.62444	74.75371	Z. cavirostris	Cuvier's beaked whale	2	0	0	
21-Oct-15	11:54	35.62066	74.74959	G. macrorhynchus	Short-finned pilot whale	50	0	0	
21-Oct-15	13:41	35.60037	74.79425	T. truncatus	Bottlenose dolphin	40	0	116	
21-Oct-15	14:43	35.65215	74.78967	T. truncatus	Bottlenose dolphin	15	0	43	TtTag028

Table 3. Number of cetacean sightings for each species observed during fieldwork in the Cape Hatteras survey area, January–December 2 2015.

Species	Sightings 2015
Delphinus delphis	2
Globicephala macrorhynchus	43
Grampus griseus	1
Kogia sp.	1
Physeter macrocephalus	3
Stenella frontalis	2
Tursiops truncatus	37
Ziphius cavirostris	12
Unidentified beaked whale	1
Unidentified delphinid	1
Unidentified small whale	1
Total:	104

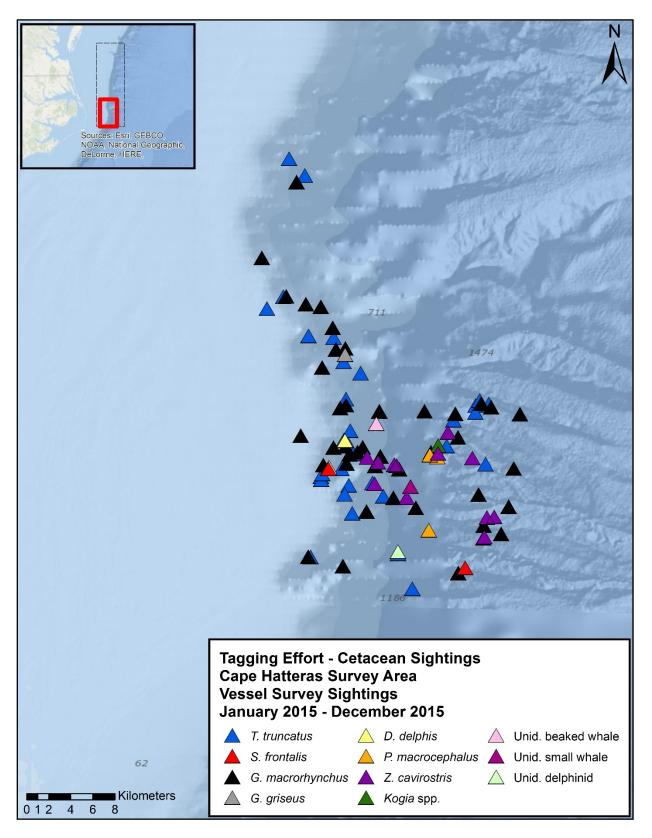


Figure 3. Distribution of all cetacean sightings observed during fieldwork in the Cape Hatteras survey area, January–December 2015.

2

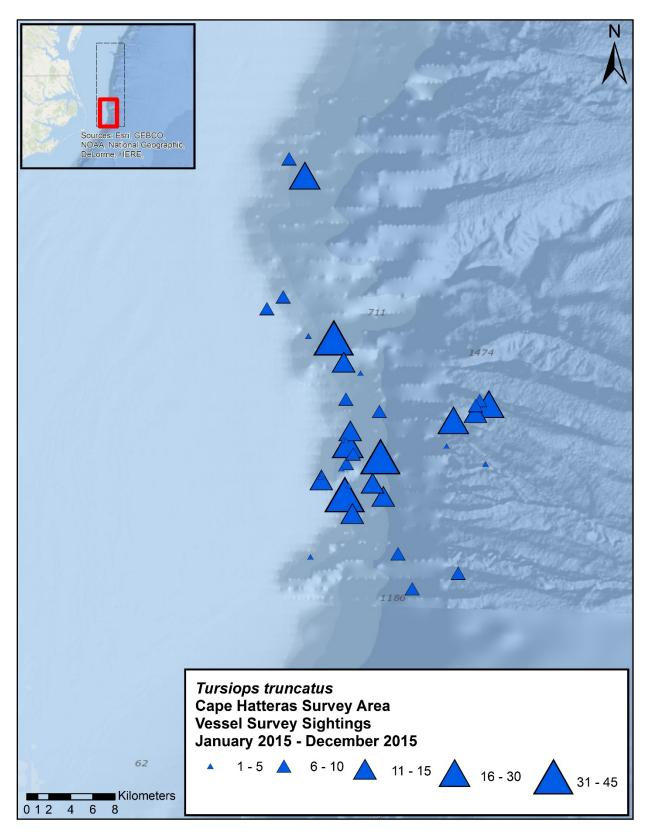


Figure 4. Distribution of bottlenose dolphin sightings observed during fieldwork in the Cape Hatteras survey area, January –December 2015. Symbol size indicates group size.

2

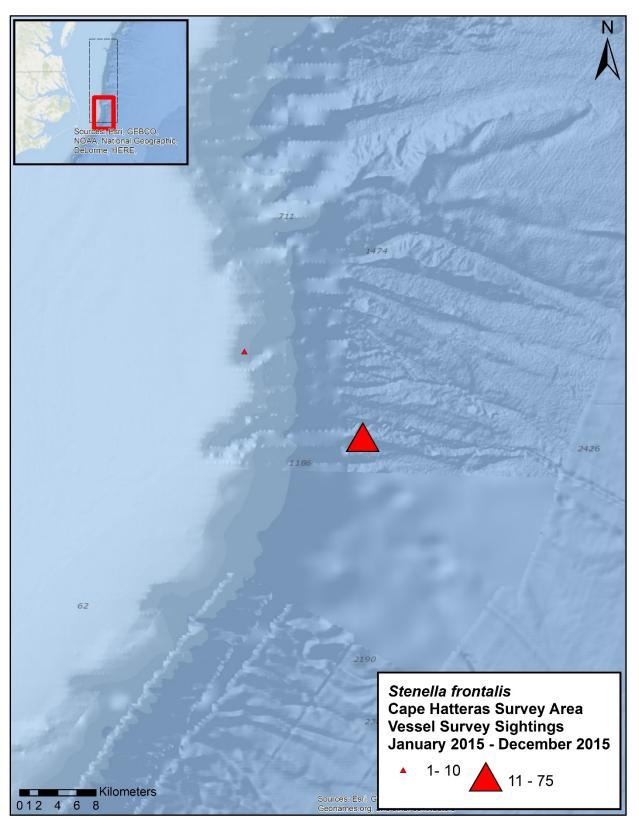


Figure 5. Distribution of Atlantic spotted dolphin sightings observed during fieldwork in the Cape Hatteras survey area, January –December 2015. Symbol size indicates group size.

2

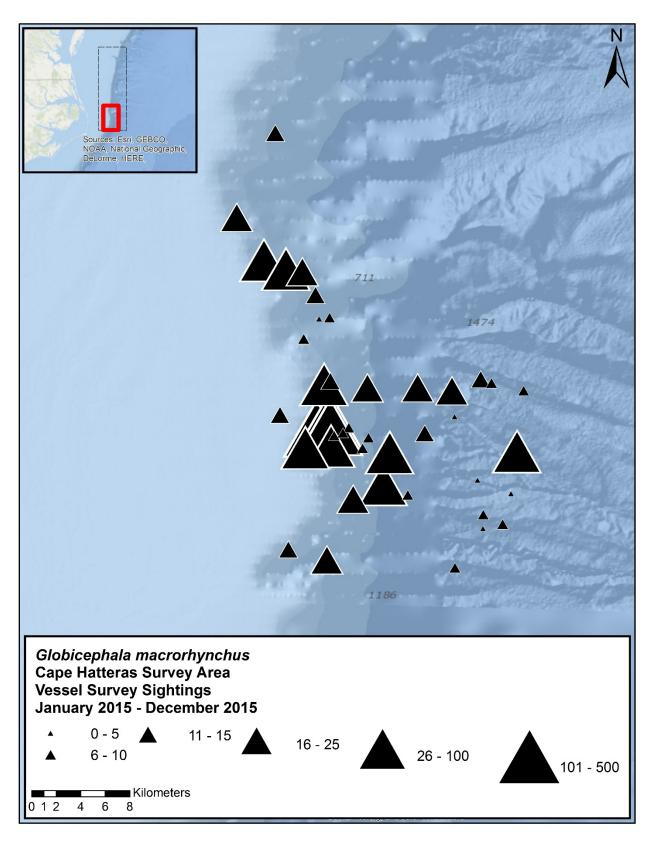


Figure 6. Distribution of short-finned pilot whale sightings observed during fieldwork in the Cape Hatteras survey area, January –December 2015. Symbol size indicates group size.

2

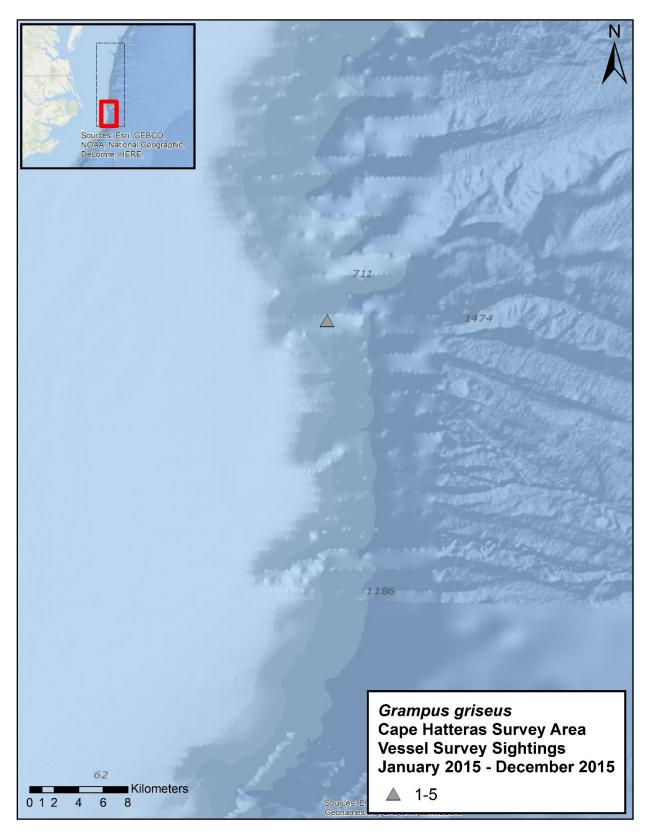


Figure 7. Distribution of Risso's dolphin sightings observed during fieldwork in the Cape Hatteras survey area, January –December 2015. Symbol size indicates group size.

2

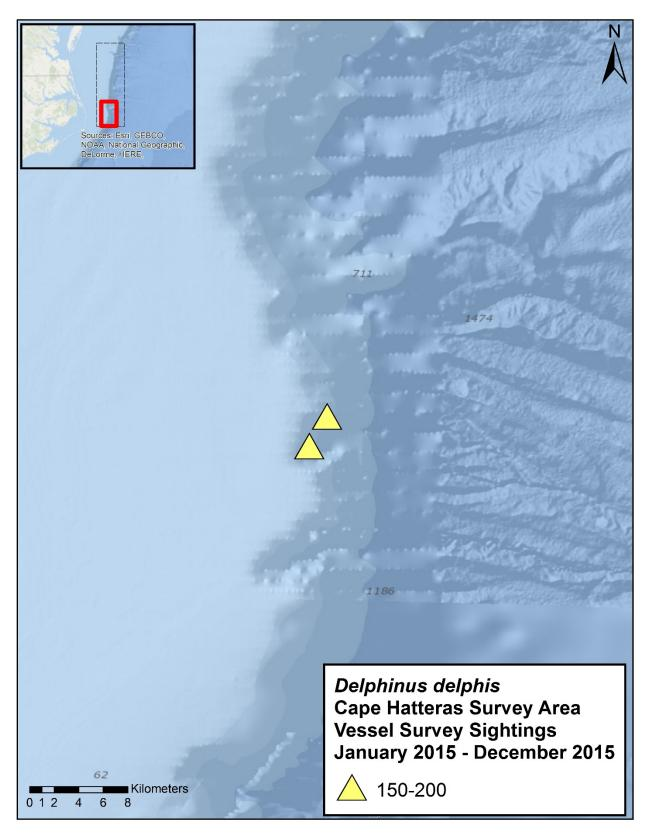


Figure 8. Distribution of short-beaked common dolphin sightings observed during fieldwork in the Cape Hatteras survey area, January –December 2015. Symbol size indicates group size.

2

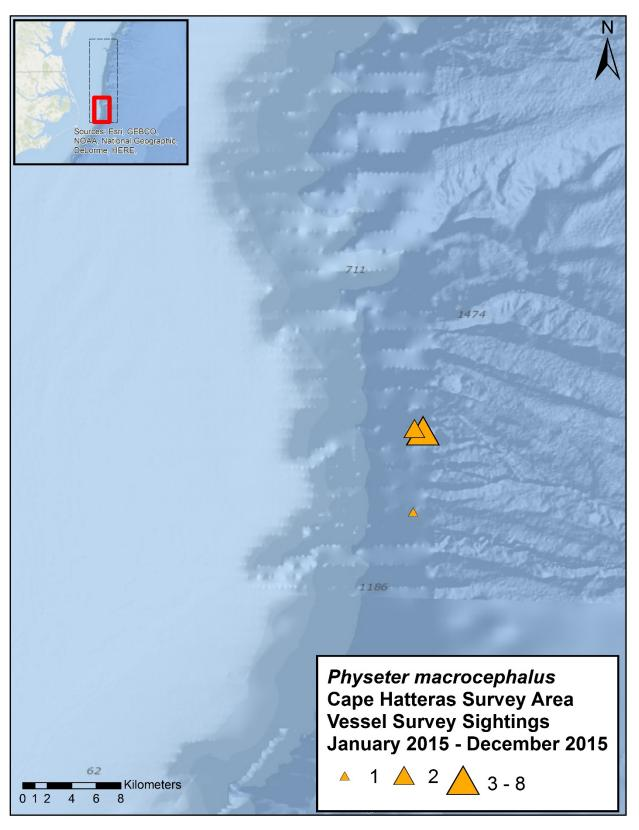


Figure 9. Distribution of sperm whale sightings observed during fieldwork in the Cape Hatteras survey area, January –December 2015. Symbol size indicates group size.

2

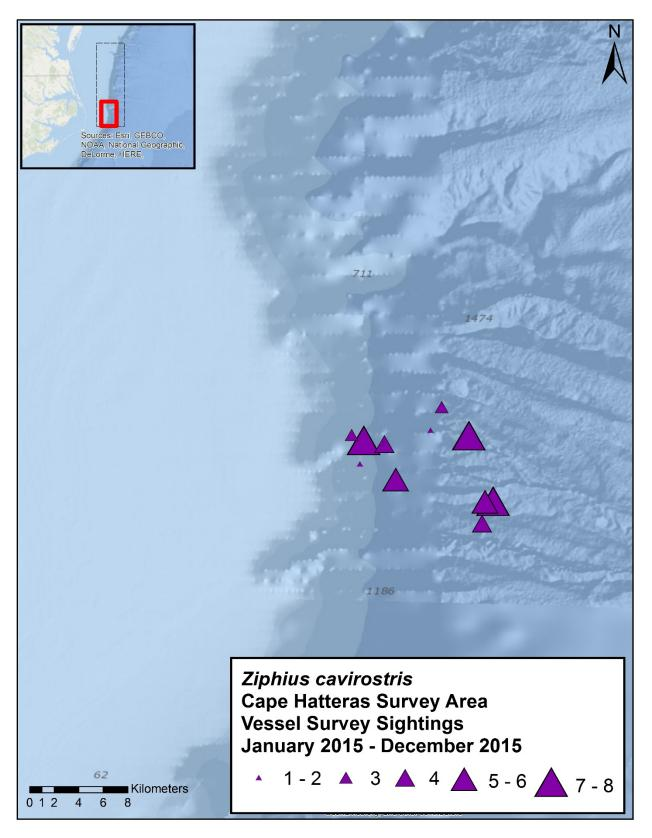


Figure 10. Distribution of Cuvier's beaked whale sightings observed during fieldwork in the Cape Hatteras survey area, January –December 2015. Symbol size indicates group size.

2

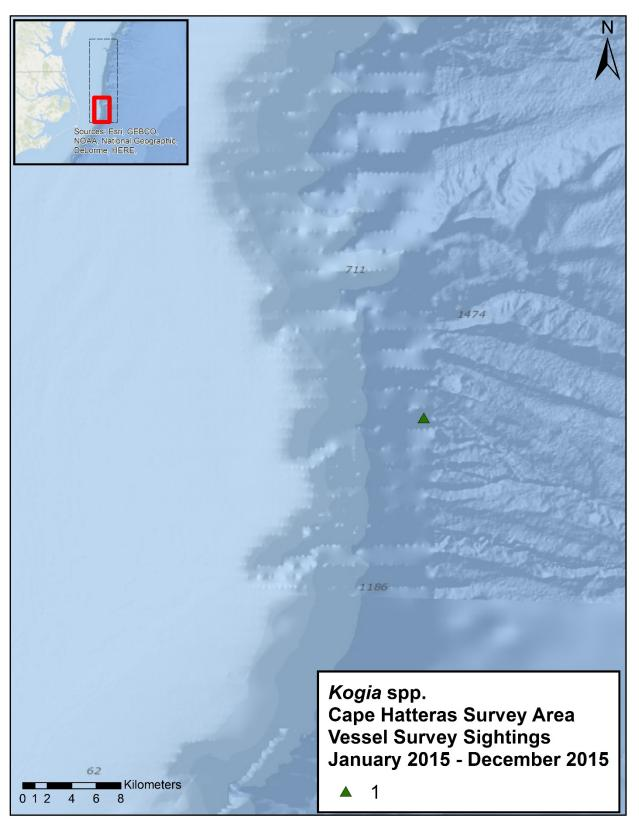


Figure 11. Distribution of Kogia sp. sightings observed during fieldwork in the Cape Hatteras survey area, January –December 2015. Symbol size indicates group size.

2

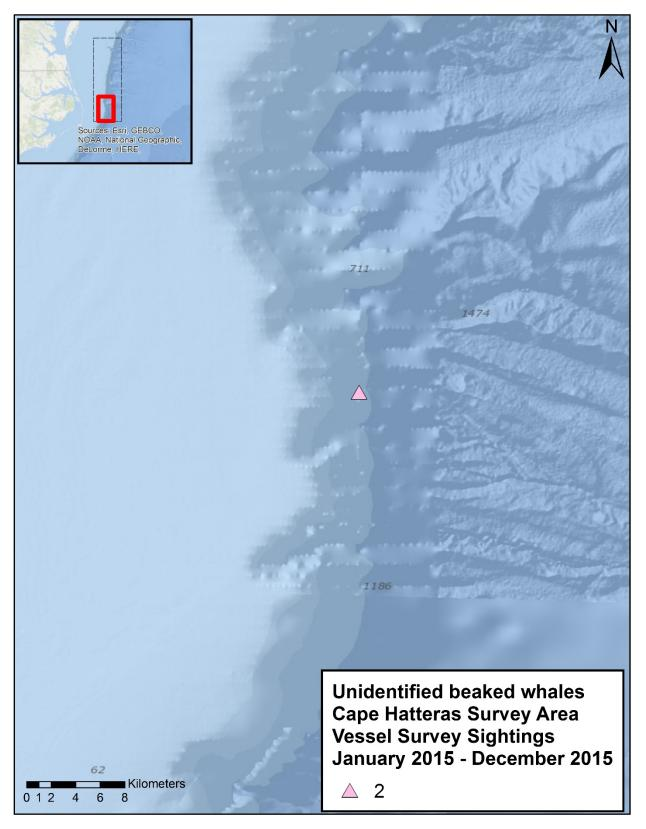


Figure 12. Distribution of unidentified beaked whale sightings observed during fieldwork in the Cape Hatteras survey area, January –December 2015. Symbol size indicates group size.

2




Figure 13. Distribution of unidentified small whale sightings observed during fieldwork in the Cape Hatteras survey area, January–December 2015.

2

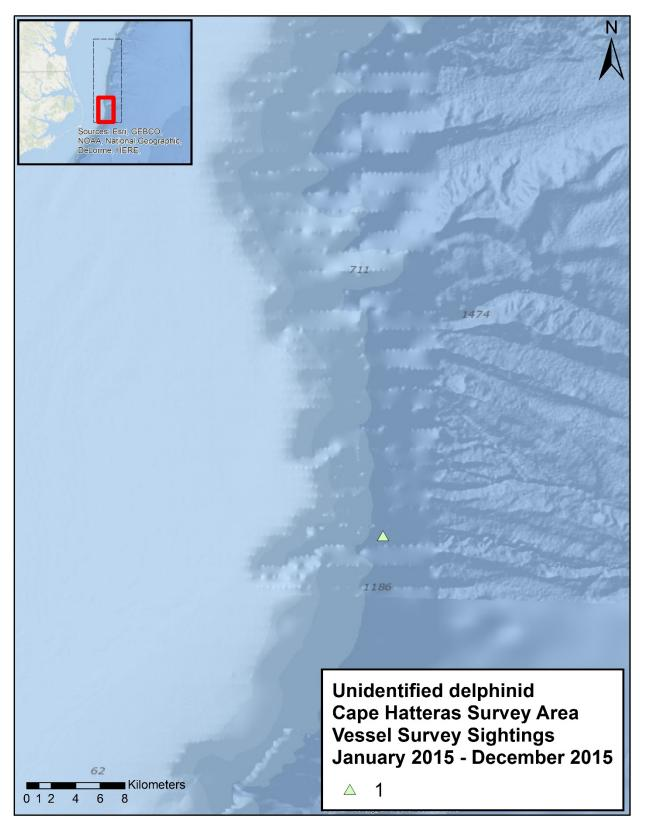


Figure 14. Distribution of unidentified delphinid sightings observed during fieldwork in the Cape Hatteras survey area, January–December 2015. Symbol size indicates group size.

2

Table 4. Sea turtle sightings observed during fieldwork in the Cape Hatteras survey area, January– December 2015.

Date	Date Time		ate Time Latitude Lo		Longitude (W)	Species	Common Name	Group Size
16-May-15	14:05	35.67436	74.78243	C. caretta	Loggerhead turtle	1		
16-Oct-15	10:12	35.59307	74.76678	D. coriacea	Leatherback turtle	1		
20-Oct-15	14:05	35.67697	74.63439	D. coriacea	Leatherback turtle	1		
21-Oct-15	09:07	35.63266	74.78489	D. coriacea	Leatherback turtle	1		
21-Oct-15	09:57	35.62460	74.75076	D. coriacea	Leatherback turtle	1		

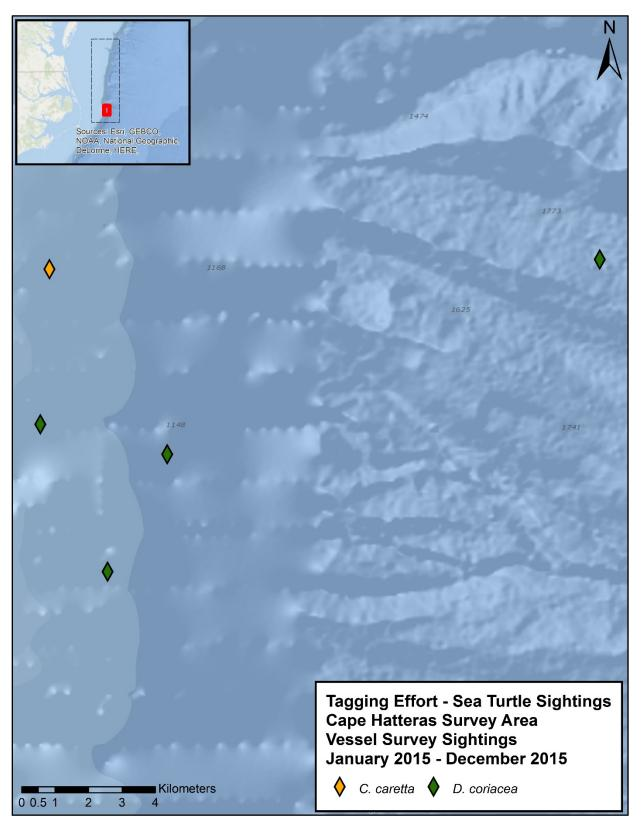


Figure 15. Distribution of sea turtle sightings observed during fieldwork in the Cape Hatteras survey area, January–December 2015.

2

3.2 Tagging

- 2 Observers deployed four DTags on short-finned pilot whales in the reporting period (**Table 5**,
- 3 **Figure 16**).

1

- 4 DTags were deployed on two short-finned pilot whales on 25 May 2015. The first animal,
- 5 Gm_15_145a, was tagged shortly after going on effort, but the tag was jettisoned after
- 6 approximately one hr. The second DTag was attached to pilot whale Gm_15_145b for
- 7 approximately 6.5 hr, during which a behavioral focal follow was conducted and a biopsy
- 8 sample was obtained. This individual exhibited 11 foraging dives, all containing terminal
- 9 echolocation buzzes indicative of foraging attempts. All of these dives were shallower than 400
- meters (**Figure 17**). The dives occurred in bouts interspaced by periods of surface time.
- On 01 June 2015, a DTag was deployed on a short-finned pilot whale, Gm_15_152a, but the
- duration of this deployment was only seven minutes. The following day both the R/Vs R.T.
- 13 Barber and Exocetus were used to deploy a DTag on pilot whale Gm_15_153a for
- 14 approximately 3.75 hr. A behavioral focal follow was conducted for the duration of the tagging,
- and a biopsy sample was obtained from the individual. The individual exhibited eight foraging
- dives, all containing terminal echolocation buzzes indicative of foraging attempts. All eight dives
- were deeper than 600 meters and lasted approximately 20 minutes, followed by a short surface
- 18 duration (**Figure 18**).
- 19 Researchers from Cascadia Research Collective deployed 30 satellite tags on four species of
- 20 odontocete cetaceans in the Cape Hatteras survey area in 2015. Tags were deployed on 19
- 21 short-finned pilot whales, four bottlenose dolphins, six Cuvier's beaked whales, and one sperm
- whale (**Table 5**, **Figure 16**). Nine tags transmitted dive data (Wildlife Computers, Mk10 tags):
- four on Cuvier's beaked whales, four on short-finned pilot whales, and one on a sperm whale.
- 24 All other satellite tags were location-only (Wildlife Computers, Smart Position and Temperature
- 25 tags). Several tags were still transmitting in 2016, and a summary of these deployments is
- provided in **Table 6**, but please refer to Cascadia Research Collective's report for a full analysis
- 27 of the data obtained from the satellite-tagged individuals (Baird et al. 2016).

3.3 Biopsy Sampling

- 29 Observers obtained 12 biopsy samples from four species of cetaceans, including two deep-
- 30 diving odontocete species: short-finned pilot whales (n=8) and Cuvier's beaked whales (n=2).
- 31 Samples also were obtained from single bottlenose and Atlantic spotted dolphins (**Table 7**,
- 32 **Figure 19**). Genetic analysis of extracted deoxyribonucleic acid from bottlenose dolphin biopsy
- 33 samples collected in the Cape Hatteras study area between May 2011 and July 2013 confirmed
- that all of the sampled dolphins were of the offshore ecotype, suggesting there is limited overlap
- 35 between coastal and offshore populations in the study area. Voucher specimens from all these
- 36 samples have or will be archived with the Southeast Fisheries Science Center in Lafayette,
- 37 Louisiana.

1 Table 5. Tag deployments on odontocete cetaceans in the Cape Hatteras survey area, January-December 2015.

Date	Time	Latitude (N)	Longitude (W)	Species	Common Name	Sighting #	Tag Type ¹	Tag #²
16-May-15	9:04	35.77279	74.85675	G. macrorhynchus	Short-finned pilot whale	1	satellite - SPOT	GmTag122
16-May-15	12:08	35.72600	74.81323	G. macrorhynchus	Short-finned pilot whale	5	satellite - Mk10	GmTag123
16-May-15	13:04	35.71312	74.79474	G. macrorhynchus	Short-finned pilot whale	8	satellite - SPOT	GmTag124
19-May-15	9:14	35.54482	74.69516	T. truncatus	Bottlenose dolphin	2	satellite - SPOT	TtTag024
19-May-15	15:10	35.63226	74.79073	G. macrorhynchus	Short-finned pilot whale	12	satellite - SPOT	GmTag125
19-May-15	16:20	35.64534	74.79386	G. macrorhynchus	Short-finned pilot whale	13	satellite - SPOT	GmTag126
19-May-15	16:53	35.64647	74.79402	G. macrorhynchus	Short-finned pilot whale	13	satellite - Mk10	GmTag127
25-May-15	10:25	35.61452	74.80873	G. macrorhynchus	Short-finned pilot whale	1	DTag	Gm_15_145a
25-May-15	11:07	35.61650	74.81035	G. macrorhynchus	Short-finned pilot whale	1	DTag	Gm_15_145b
1-Jun-15	11:12	35.75302	74.82471	G. macrorhynchus	Short-finned pilot whale	3	DTag	Gm_15_152a
2-Jun-15	11:50	35.69973	74.78144	G. macrorhynchus	Short-finned pilot whale	7	DTag	Gm_15_153a
14-Jun-15	9:07	35.60452	74.74287	Z. cavirostris	Cuvier's beaked whale	1	satellite - Mk10	ZcTag038
14-Jun-15	11:26	35.63990	74.70941	Z. cavirostris	Cuvier's beaked whale	1	satellite - SPOT	ZcTag039
14-Jun-15	14:12	35.62844	74.72081	P. macrocephalus	Sperm whale	11	satellite - Mk10	PmTag026
14-Jun-15	15:59	35.63165	74.68653	Z. cavirostris	Cuvier's beaked whale	12	satellite - Mk10	ZcTag040
16-Jun-15	13:17	35.58458	74.77744	G. macrorhynchus	Short-finned pilot whale	7	satellite - SPOT	GmTag128
16-Jun-15	15:03	35.60147	74.76542	G. macrorhynchus	Short-finned pilot whale	8	satellite - SPOT	GmTag129
16-Jun-15	16:24	35.60539	74.78318	G. macrorhynchus	Short-finned pilot whale	8	satellite - SPOT	GmTag130
16-Jun-15	16:59	35.61270	74.77916	G. macrorhynchus	Short-finned pilot whale	8	satellite - SPOT	GmTag131
15-Oct-15	9:48	35.60974	74.77007	Z. cavirostris	Cuvier's beaked whale	2	satellite - Mk10	ZcTag041
15-Oct-15	12:30	35.66607	74.76415	G. macrorhynchus	Short-finned pilot whale	4	satellite - SPOT	GmTag134
15-Oct-15	12:42	35.65881	74.75601	T. truncatus	Bottlenose dolphin	5	satellite - SPOT	TtTag026
15-Oct-15	13:15	35.64992	74.76252	G. macrorhynchus	Short-finned pilot whale	4	satellite - Mk10	GmTag135
16-Oct-15	11:38	35.54200	74.79621	G. macrorhynchus	Short-finned pilot whale	5	satellite - SPOT	GmTag136

Date	Time	Latitude (N)	Longitude (W)	Species	Common Name	Sighting #	Tag Type ¹	Tag # ²
20-Oct-15	9:42	35.61745	74.81490	G. macrorhynchus	Short-finned pilot whale	1	satellite - SPOT	GmTag137
20-Oct-15	10:07	35.61040	74.81247	G. macrorhynchus	Short-finned pilot whale	1	satellite - Mk10	GmTag138
20-Oct-15	13:54	35.67383	74.63390	G. macrorhynchus	Short-finned pilot whale	7	satellite - SPOT	GmTag139
20-Oct-15	14:58	35.67718	74.66619	T. truncatus	Bottlenose dolphin	11	satellite - SPOT	Tt Tag 027
20-Oct-15	15:50	35.66832	74.71029	G. macrorhynchus	Short-finned pilot whale	14	satellite - SPOT	GmTag140
20-Oct-15	16:17	35.66649	74.73143	G. macrorhynchus	Short-finned pilot whale	15	satellite - SPOT	GmTag141
21-Oct-15	9:33	35.63042	74.76779	G. macrorhynchus	Short-finned pilot whale	4	satellite - SPOT	GmTag142
21-Oct-15	10:04	35.62444	74.75371	Z. cavirostris	Cuvier's beaked whale	5	satellite - Mk10	ZcTag042
21-Oct-15	10:59	35.62518	74.74822	Z. cavirostris	Cuvier's beaked whale	5	satellite - SPOT	ZcTag043
21-Oct-15	14:49	35.65726	74.78853	T. truncatus	Bottlenose dolphin	10	satellite - SPOT	TtTag028

¹Mk10=location and dive data tag; SPOT= Smart Position and Temperature (location only)

² Gm=*Globicephala macrorhynchus* (short-finned pilot whale); Pm=Physeter macrocephalus (sperm whale); Tt=*Tursiops truncatus* (bottlenose dolphin); Zc=*Ziphius cavirostris* (Cuvier's beaked whale)

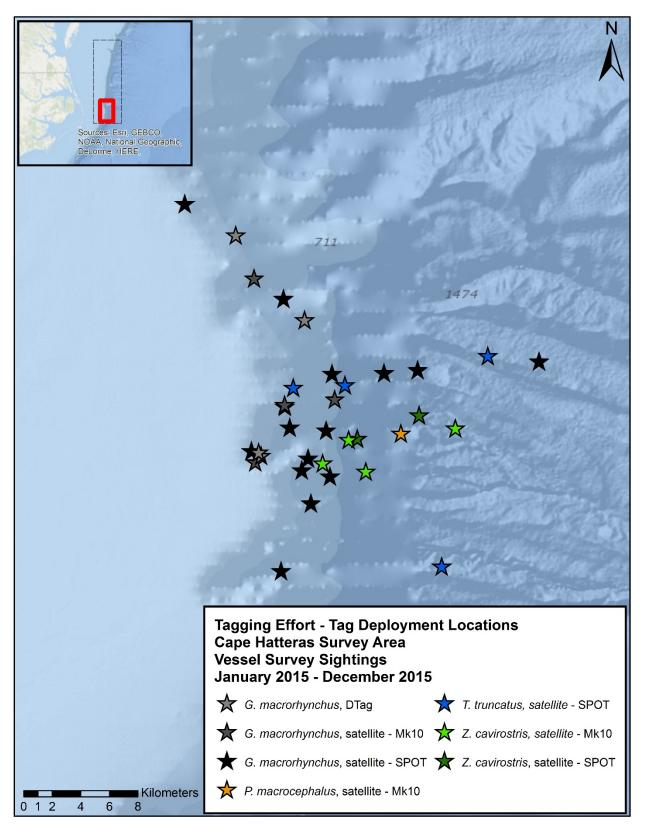
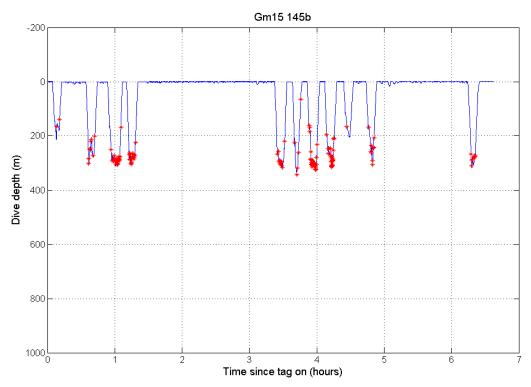


Figure 16. Locations of tag deployments in the Cape Hatteras survey area, January–December 2015.

2



4

Figure 17. Dive profile of Gm_15_145b from 25 May 2015 DTag record. Red symbols designate foraging buzzes.

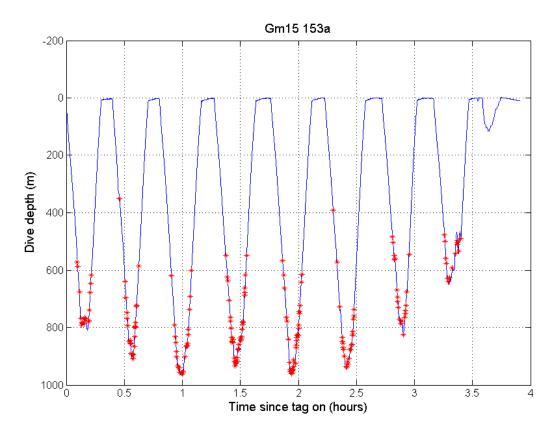


Figure 18. Dive profile of Gm_15_153a from 02 June 2015 DTag record. Red symbols designate foraging buzzes.

Table 6. Summary of satellite tag deployments in the Cape Hatteras survey area, January–December 2015.

1	Tag	Animal	ARGOS	Last
Deployment ¹	Type ²	ID	ID	Transmission
GmTag122	SPOT	23747	42140	13-Jul-15
GmTag123	Mk10	53644	42140	25-May-15
GmTag124	SPOT	145102	42140	16-Jul-15
TtTag024	SPOT	98365	42143	06-Jun-15
GmTag125	SPOT	102475	42143	05-Oct-15
GmTag126	SPOT	94825	42143	03-Jul-15
GmTag127	Mk10	94814	42143	19-Jun-15
ZcTag038	Mk10	102473	42169	09-Aug-15
ZcTag039	SPOT	144024	42169	24-Jul-15
PmTag026	Mk10	94804	42169	26-Jun-15
ZcTag040	Mk10	145106	42169	16-Jun-15
GmTag128	SPOT	98363	42171	25-Jul-15
GmTag129	SPOT	144023	42171	25-Jun-15
GmTag130	SPOT	109833	42171	
GmTag131	SPOT	102463	42171	18-Sep-15
ZcTag041	Mk10	94816	42292	19-Nov-15
GmTag134	SPOT	109827	42292	12-Dec-15
TtTag026	SPOT	102466	42292	04-Nov-15
GmTag135	Mk10	94813	42292	15-Nov-15
GmTag136	SPOT	144030	42293	
GmTag137	SPOT	102465	42297	
GmTag138	Mk10	94796	42297	14-Nov-15
GmTag139	SPOT	145109	42297	23-Dec-15
TtTag027	SPOT	144025	42297	18-Nov-15
GmTag140	SPOT	98367	42297	02-Nov-15
GmTag141	SPOT	145103	42297	24-Nov-15
GmTag142	SPOT	94805	42298	
ZcTag042	Mk10	98360	42298	19-Dec-15
ZcTag043	SPOT	144027	42298	17-Dec-15
TtTag028	SPOT	94798	42298	13-Nov-15

¹ Gm=Globicephala macrorhynchus (short-finned pilot whale); Pm=Physeter macrocephalus (sperm whale); Tt=Tursiops truncatus (bottlenose dolphin); Zc=Ziphius cavirostris (Cuvier's beaked whale)

1

² Mk10=location and dive data tag; SPOT= Smart Position and Temperature (location only)

Table 7. Biopsy samples collected from animals during fieldwork in the Cape Hatteras survey area, January 2015–December 2015.

Date	Time	Latitude (N)	Longitude (W)	Species	Common Name	Sample#	WhaleID
16-May-15	9:14	35.76860	74.85451	G. macrorhynchus	Short-finned pilot whale	ZTS_15_03	GmTag122
16-May-15	12:23	35.72227	74.81543	G. macrorhynchus	Short-finned pilot whale	ZTS_15_04	GmTag123
16-May-15	13:18	35.70420	74.79627	G. macrorhynchus	Short-finned pilot whale	ZTS_15_05	GmTag124
19-May-15	9:26	35.54889	74.68750	T. truncatus	Bottlenose dolphin	ZTS_15_06	TtTag024
25-May-15	10:37	35.61527	74.81041	G. macrorhynchus	Short-finned pilot whale	ZTS_15_12	GmTag127
25-May-15	12:15	35.61187	74.80881	G. macrorhynchus	Short-finned pilot whale	ZTS_15_13	
25-May-15	14:33	35.59926	74.80375	G. macrorhynchus	Short-finned pilot whale	ZTS_15_14	
25-May-15	14:45	35.60885	74.80488	G. macrorhynchus	Short-finned pilot whale	DMW_15_01	Gm_15_145b
1-Jun-15	14:34	35.62637	74.77001	Z. cavirostris	Cuvier's beaked whale	ZTS_15_15	
2-Jun-15	15:23	35.70066	74.80597	G. macrorhynchus	Short-finned pilot whale	ZTS_15_16	Gm_15_153a
14-Jun-15	11:27	35.63925	74.70812	Z. cavirostris	Cuvier's beaked whale	ZTS_15_17	
16-Jun-15	11:05	35.54026	74.69588	S. frontalis	Atlantic spotted dolphin	AJR_15_01	

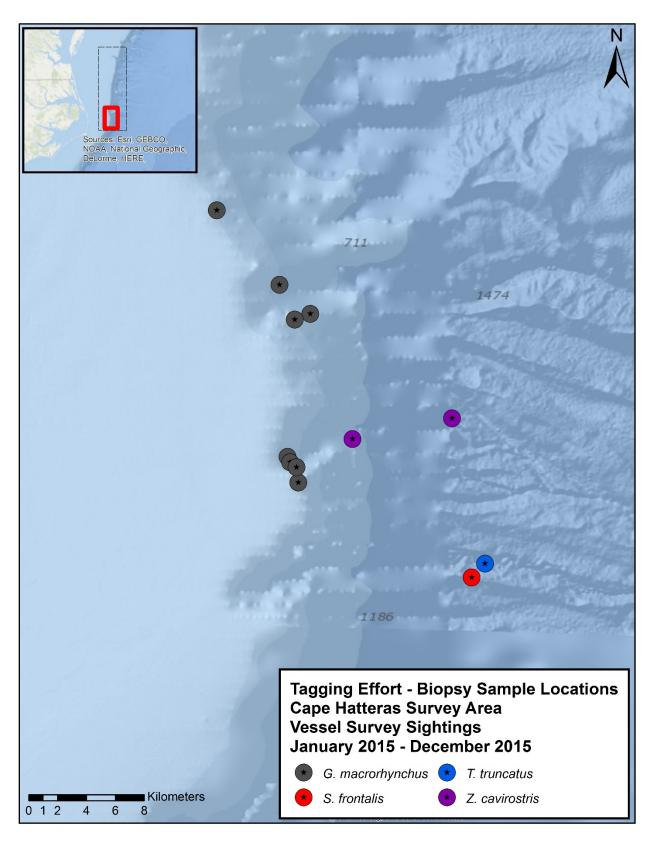


Figure 19. Distribution of biopsy sample locations collected during fieldwork in the Cape Hatteras survey area, January-December 2015.

2

1 4. Acknowledgements

- 2 We thank Joel Bell (Naval Facilities Engineering Command Atlantic) for his continued support
- 3 and guidance. Daniel Webster from Cascadia Research Collective led the satellite-tagging
- 4 efforts; we also thank Robin Baird for his assistance with this component of our work. For help
- 5 with fieldwork, we thank Vincent Janik, Will Cioffi, Logan Pallin, and Laura Mannocci. Surveys
- 6 were conducted under National Oceanic and Atmospheric Administration (NOAA) Scientific
- 7 Permit 16473 held by the University of North Carolina Wilmington, NOAA Scientific Permit
- 8 14809 held by Douglas Nowacek, and NOAA General Authorizations 808-1798-01, 808-1798-
- 9 02, and 16185 held by Duke University.

Literature Cited

- 11 Baird, R.W., D.L. Webster, Z. Swaim, H.J. Foley, D.B. Anderson, and A.J. Read. 2016. Spatial
- 12 Use by Odontocetes Satellite Tagged off Cape Hatteras, North Carolina, in 2015.
- 13 Prepared for U.S. Fleet Forces Command. Submitted to Naval Facilities Engineering
- 14 Command Atlantic, Norfolk, Virginia, under Contract No. N62470-10-3011, Task Orders
- 15 14 and 21, issued to HDR Inc., Virginia Beach, Virginia. 17 February 2016.
- 16 Foley, H.J, D.M. Waples, L.J. Pallin, K.W. Urian, Z.T Swaim, and A.J. Read. 2016. Small Vessel
- 17 Surveys for Protected Species in Navy OPAREAs off the U.S. Atlantic Coast: 2015
- 18 Annual Progress Report. Prepared for U.S. Fleet Forces Command. Submitted to Naval
- 19 Facilities Engineering Command Atlantic, Norfolk, Virginia, under Contract No. N62470-
- 20 10-3011, Task Order 49, issued to HDR, Inc., Virginia Beach, Virginia. 12 February
- 21 2016.

- 22 Johnson, M.P., and P.L. Tyack. 2003. A digital acoustic recording tag for measuring the
- response of wild marine mammals to sound. *IEEE Journal of Oceanic Engineering* 28:
- 24 3-12.

DoN Deep Divers and Satellite Tagging Project in the Virginia Capes OPAREA-Cape Hatteras, NC: 2015 Annual Progress Report
This page intentionally left blank.